SCREENING REPORT FOR AN ENVIRONMENTAL AUTHORIZATION AS REQUIRED BY THE 2014 EIA REGULATIONS – PROPOSED SITE ENVIRONMENTAL SENSITIVITY

EIA Reference number: 1585 EIMS

Project name: Eco Partners, NuVest EIA **Project title:** Eco Partners, NuVest EIA

Date screening report generated: 14/06/2023 16:10:26

Applicant: NuVest **Compiler:** EIMS

Compiler signature: Jessica Jodaan

Application Category: Infrastructure | Localised infrastructure | Storage | Dangerous

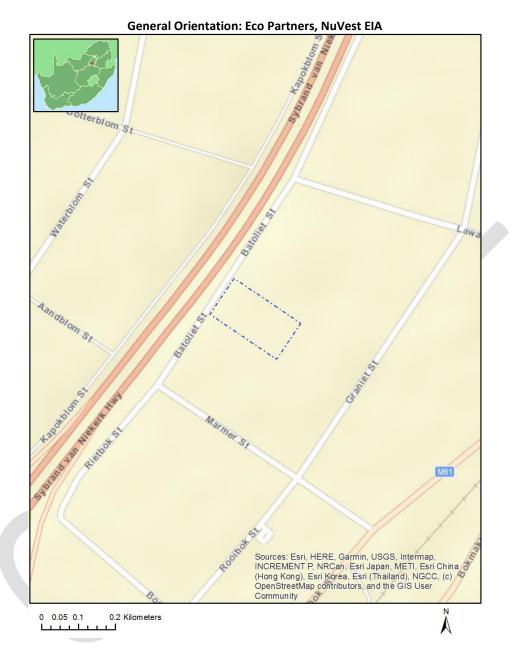
Goods | Chemicals

Table of Contents

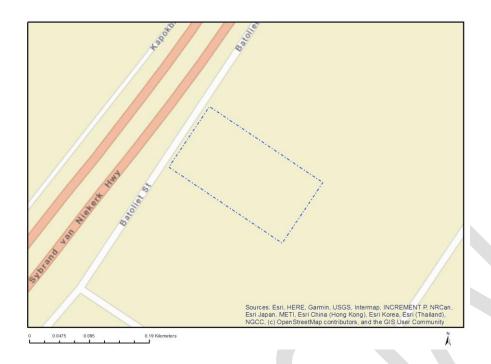
Proposed Project Location	. 3
Orientation map 1: General location	. 3
Map of proposed site and relevant area(s)	. 4
Cadastral details of the proposed site	. 4
Wind and Solar developments with an approved Environmental Authorisation or applications under consideration within 30 km of the proposed area	. 4
Environmental Management Frameworks relevant to the application	. 5
Environmental screening results and assessment outcomes	. 5
Relevant development incentives, restrictions, exclusions or prohibitions	. 5
Proposed Development Area Environmental Sensitivity	
Specialist assessments identified	. 6
Results of the environmental sensitivity of the proposed area	. 8
MAP OF RELATIVE AGRICULTURE THEME SENSITIVITY	.8
MAP OF RELATIVE ANIMAL SPECIES THEME SENSITIVITY	.9
MAP OF RELATIVE AQUATIC BIODIVERSITY THEME SENSITIVITY	LO
MAP OF RELATIVE ARCHAEOLOGICAL AND CULTURAL HERITAGE THEME SENSITIVITY1	11
MAP OF RELATIVE CIVIL AVIATION THEME SENSITIVITY1	
MAP OF RELATIVE DEFENCE THEME SENSITIVITY1	13
MAP OF RELATIVE PALEONTOLOGY THEME SENSITIVITY1	L4
MAP OF RELATIVE PLANT SPECIES THEME SENSITIVITY	15
MAP OF RELATIVE TERRESTRIAL BIODIVERSITY THEME SENSITIVITY	16

Proposed Project Location

Orientation map 1: General location



Map of proposed site and relevant area(s)



Cadastral details of the proposed site

Property details:

No	Farm Name	Farm/ Erf	Portion	Latitude	Longitude	Property
		No				Туре
1	WITKOPPIE	373	0	26°31'18.96S	28°5'26.05E	Farm
2	WITKOPPIE	373	11	26°30'27.31S	28°2'28.64E	Farm Portion
3	VALLEY SETTLEMENTS	110	0	26°30'38.13S	28°2'40.41E	Agri Holding
	NO 3					

Development footprint¹ vertices: No development footprint(s) specified.

Wind and Solar developments with an approved Environmental Authorisation or applications under consideration within 30 km of the proposed area

No	EIA Reference No	Classification	Status of application	Distance from proposed area (km)
1	14/12/16/3/3/2/825	Solar PV	Approved	7.7
2	14/12/16/3/3/2/753	Solar PV	Approved	27.4

¹ "development footprint", means the area within the site on which the development will take place and incudes all ancillary developments for example roads, power lines, boundary walls, paving etc. which require vegetation clearance or which will be disturbed and for which the application has been submitted.

Environmental Management Frameworks relevant to the application



Environmental	LINK
Management	
Framework	
Gauteng EMF	https://screening.environment.gov.za/ScreeningDownloads/EMF/GPEMF
	2021 Gazette and summary.pdf

Environmental screening results and assessment outcomes

The following sections contain a summary of any development incentives, restrictions, exclusions or prohibitions that apply to the proposed development site as well as the most environmental sensitive features on the site based on the site sensitivity screening results for the application classification that was selected. The application classification selected for this report is: Infrastructure | Localised infrastructure | Storage | Dangerous Goods | Chemicals.

Relevant development incentives, restrictions, exclusions or prohibitions

The following development incentives, restrictions, exclusions or prohibitions and their implications that apply to this site are indicated below.

Incentive, restriction	Implication
incentive, restriction	implication
or prohibition	
or prohibition	

Strategic Transmission	https://screening.environment.gov.za/ScreeningDownloads/Developmen
Corridor-Central corridor	tZones/Combined_EGI.pdf
Air Quality-Vaal Triangle	https://screening.environment.gov.za/ScreeningDownloads/Developmen
Airshed Priority Area	tZones/Final VTAPA AQMP 20090408 -15 April 2009.pdf
Strategic Gas Pipeline	https://screening.environment.gov.za/ScreeningDownloads/Developmen
Corridors-Phase 3:	tZones/Combined GAS.pdf
Richards Bay to Gauteng	<u></u>
Gauteng EMF-Urban	https://screening.environment.gov.za/ScreeningDownloads/Developmen
development zone 1	tZones/Zone1 2021.pdf

Proposed Development Area Environmental Sensitivity

The following summary of the development site environmental sensitivities is identified. Only the highest environmental sensitivity is indicated. The footprint environmental sensitivities for the proposed development footprint as identified, are indicative only and must be verified on site by a suitably qualified person before the specialist assessments identified below can be confirmed.

Theme	Very High sensitivity	High sensitivity	Medium sensitivity	Low sensitivity
Agriculture Theme		X		
Animal Species Theme			X	
Aquatic Biodiversity Theme				Х
Archaeological and Cultural Heritage Theme				Х
Civil Aviation Theme		X		
Defence Theme				Х
Paleontology Theme	Х			
Plant Species Theme				Х
Terrestrial Biodiversity Theme	X			

Specialist assessments identified

Based on the selected classification, and the known impacts associated with the proposed development, the following list of specialist assessments have been identified for inclusion in the assessment report. It is the responsibility of the EAP to confirm this list and to motivate in the assessment report, the reason for not including any of the identified specialist study including the provision of photographic evidence of the site situation.

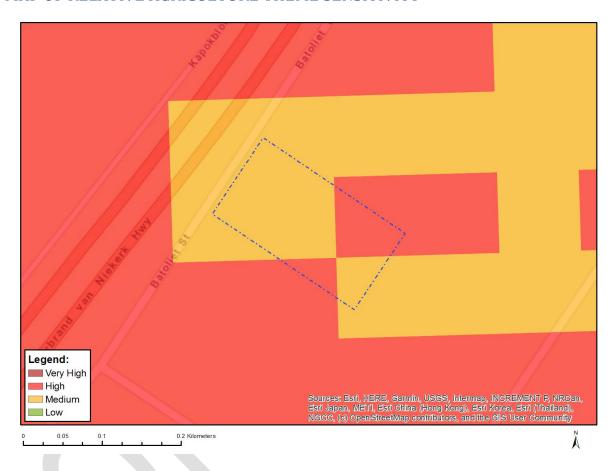
No	Specialist assessment	Assessment Protocol
1	Agricultural Impact Assessment	https://screening.environment.gov.za/ScreeningDownloads/Asse ssmentProtocols/Gazetted_General_Agriculture_Assessment_Pro tocols.pdf
2	Archaeological and Cultural Heritage Impact Assessment	https://screening.environment.gov.za/ScreeningDownloads/Asse ssmentProtocols/Gazetted General Requirement Assessment P rotocols.pdf
3	Palaeontology Impact Assessment	https://screening.environment.gov.za/ScreeningDownloads/Asse ssmentProtocols/Gazetted_General_Requirement_Assessment_P rotocols.pdf
4	Terrestrial Biodiversity Impact Assessment	https://screening.environment.gov.za/ScreeningDownloads/Asse ssmentProtocols/Gazetted Terrestrial Biodiversity Assessment

		<u>Protocols.pdf</u>
5	Aquatic Biodiversity	https://screening.environment.gov.za/ScreeningDownloads/Asse
	Impact Assessment	ssmentProtocols/Gazetted Aquatic Biodiversity Assessment Pr
		<u>otocols.pdf</u>
6	Hydrology Assessment	https://screening.environment.gov.za/ScreeningDownloads/Asse
		ssmentProtocols/Gazetted General Requirement Assessment P
		<u>rotocols.pdf</u>
7	Noise Impact Assessment	https://screening.environment.gov.za/ScreeningDownloads/Asse
		<u>ssmentProtocols/Gazetted_Noise_Impacts_Assessment_Protocol.</u>
		<u>pdf</u>
8	Traffic Impact	https://screening.environment.gov.za/ScreeningDownloads/Asse
	Assessment	<u>ssmentProtocols/Gazetted_General_Requirement_Assessment_P</u>
		<u>rotocols.pdf</u>
9	Geotechnical Assessment	https://screening.environment.gov.za/ScreeningDownloads/Asse
		ssmentProtocols/Gazetted General Requirement Assessment P
		<u>rotocols.pdf</u>
10	Socio-Economic	https://screening.environment.gov.za/ScreeningDownloads/Asse
	Assessment	ssmentProtocols/Gazetted_General_Requirement_Assessment_P
		<u>rotocols.pdf</u>
11	Plant Species Assessment	https://screening.environment.gov.za/ScreeningDownloads/Asse
		ssmentProtocols/Gazetted Plant Species Assessment Protocols.
		<u>pdf</u>
12	Animal Species	https://screening.environment.gov.za/ScreeningDownloads/Asse
	Assessment	ssmentProtocols/Gazetted Animal Species Assessment Protoco
		<u>ls.pdf</u>

Results of the environmental sensitivity of the proposed area.

The following section represents the results of the screening for environmental sensitivity of the proposed site for relevant environmental themes associated with the project classification. It is the duty of the EAP to ensure that the environmental themes provided by the screening tool are comprehensive and complete for the project. Refer to the disclaimer.

MAP OF RELATIVE AGRICULTURE THEME SENSITIVITY



Very High sensitivity	High sensitivity	Medium sensitivity	Low sensitivity
	X		

Sensitivity	Feature(s)
High	Land capability;09. Moderate-High/10. Moderate-High
Medium	Land capability;06. Low-Moderate/07. Low-Moderate/08. Moderate

MAP OF RELATIVE ANIMAL SPECIES THEME SENSITIVITY



Where only a sensitive plant unique number or sensitive animal unique number is provided in the screening report and an assessment is required, the environmental assessment practitioner (EAP) or specialist is required to email SANBI at eiadatarequests@sanbi.org.za listing all sensitive species with their unique identifiers for which information is required. The name has been withheld as the species may be prone to illegal harvesting and must be protected. SANBI will release the actual species name after the details of the EAP or specialist have been documented.

Very High sensitivity	High sensitivity	Medium sensitivity	Low sensitivity
		Х	

Sensitivity	Feature(s)		
Low	Subject to confirmation		
Medium Mammalia-Crocidura maquassie			

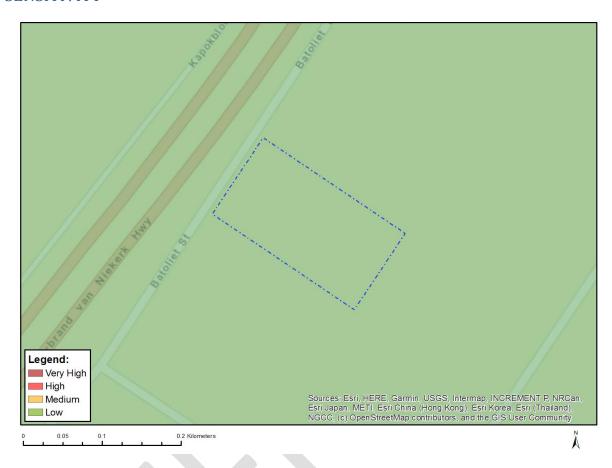
MAP OF RELATIVE AQUATIC BIODIVERSITY THEME SENSITIVITY



Very High sensitivity	High sensitivity	Medium sensitivity	Low sensitivity
			Χ

Sensitivity	Feature(s)	
Low	Low sensitivity	

MAP OF RELATIVE ARCHAEOLOGICAL AND CULTURAL HERITAGE THEME SENSITIVITY



Very High sensitivity	High sensitivity	Medium sensitivity	Low sensitivity
			Χ

Sensitivity	Feature(s)	
Low	Low sensitivity	

MAP OF RELATIVE CIVIL AVIATION THEME SENSITIVITY



Very High sensitivity	High sensitivity	Medium sensitivity	Low sensitivity
	X		

Sensitivity	Feature(s)
High	Within 8 km of other civil aviation aerodrome

MAP OF RELATIVE DEFENCE THEME SENSITIVITY



Very High sensitivity	High sensitivity	Medium sensitivity	Low sensitivity
			Χ

Sensitivity	Feature(s)	
Low	Low Sensitivity	

MAP OF RELATIVE PALEONTOLOGY THEME SENSITIVITY



Very High sensitivity	High sensitivity	Medium sensitivity	Low sensitivity
X			

Sensitivity	Feature(s)
Very High	Features with a Very High paleontological sensitivity

MAP OF RELATIVE PLANT SPECIES THEME SENSITIVITY



Where only a sensitive plant unique number or sensitive animal unique number is provided in the screening report and an assessment is required, the environmental assessment practitioner (EAP) or specialist is required to email SANBI at eiadatarequests@sanbi.org.za listing all sensitive species with their unique identifiers for which information is required. The name has been withheld as the species may be prone to illegal harvesting and must be protected. SANBI will release the actual species name after the details of the EAP or specialist have been documented.

Very High sensitivity	High sensitivity	Medium sensitivity	Low sensitivity
			Χ

Sensitivity	Feature(s)
Low	Low Sensitivity

MAP OF RELATIVE TERRESTRIAL BIODIVERSITY THEME SENSITIVITY



Very High sensitivity	High sensitivity	Medium sensitivity	Low sensitivity
X			

Sensitivity	Feature(s)
Very High	VU_Soweto Highveld Grassland