SCREENING REPORT FOR AN ENVIRONMENTAL AUTHORIZATION AS REQUIRED BY THE 2014 EIA REGULATIONS – PROPOSED SITE ENVIRONMENTAL SENSITIVITY

EIA Reference number:

Project name: Lydenburg PVProject title: Lydenburg PV

Date screening report generated: 12/07/2023 12:25:20

Applicant: Glencore Operations South Africa (Pty) Ltd

Compiler: John von Mayer

Type text here

Compiler signature:

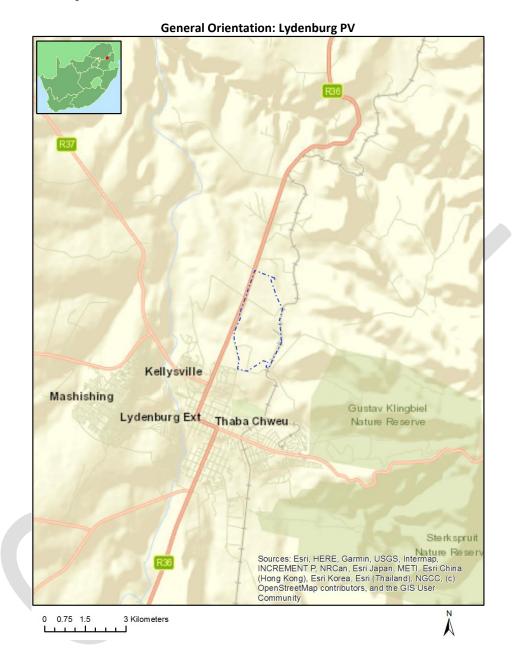
Application Category: Utilities Infrastructure | Electricity | Generation | Renewable | Solar | PV

Table of Contents

Proposed Project Location	3
Orientation map 1: General location	3
Map of proposed site and relevant area(s)	4
Cadastral details of the proposed site	4
Wind and Solar developments with an approved Environmental Authorisation or applications under consideration within 30 km of the proposed area	
Environmental Management Frameworks relevant to the application	5
Environmental screening results and assessment outcomes	6
Relevant development incentives, restrictions, exclusions or prohibitions	6
Proposed Development Area Environmental Sensitivity	6
Specialist assessments identified	6
Results of the environmental sensitivity of the proposed area	8
MAP OF RELATIVE AGRICULTURE THEME SENSITIVITY	8
MAP OF RELATIVE ANIMAL SPECIES THEME SENSITIVITY	9
MAP OF RELATIVE AQUATIC BIODIVERSITY THEME SENSITIVITY	10
MAP OF RELATIVE ARCHAEOLOGICAL AND CULTURAL HERITAGE THEME SENSITIVITY	11
MAP OF RELATIVE AVIAN THEME SENSITIVITY	12
MAP OF RELATIVE CIVIL AVIATION (SOLAR PV) THEME SENSITIVITY	13
MAP OF RELATIVE DEFENCE THEME SENSITIVITY	14
MAP OF RELATIVE LANDSCAPE (SOLAR) THEME SENSITIVITY	15
MAP OF RELATIVE PALEONTOLOGY THEME SENSITIVITY	16
MAP OF RELATIVE PLANT SPECIES THEME SENSITIVITY	17
MAP OF RELATIVE RFI THEME SENSITIVITY	18
MAP OF RELATIVE TERRESTRIAL BIODIVERSITY THEME SENSITIVITY	19

Proposed Project Location

Orientation map 1: General location



Map of proposed site and relevant area(s)



Cadastral details of the proposed site

Property details:

No	Farm Name	Farm/ Erf	Portion	Latitude	Longitude	Property
NO	railli Naille	No	Portion	Latitude	Longitude	Туре
1	LYDENBURG	2540	0	25°3'51.78S	30°28'15.31E	Erven
2	LYDENBURG	2541	0	25°4'3.44S	30°27'51.23E	Erven
3	TOWNLANDS OF LYDENBURG	31	0	25°5'24.01S	30°27'25.68E	Farm
4	POTLOODSPRUIT	30	0	25°2'36.79S	30°29'52.54E	Farm
5	TOWNLANDS OF LYDENBURG	31	103	25°4'45.01S	30°27'47.47E	Farm Portion
6	TOWNLANDS OF LYDENBURG	31	39	25°5'0.17S	30°27'8.63E	Farm Portion
7	POTLOODSPRUIT	30	143	25°3'16.35S	30°28'11.31E	Farm Portion
8	TOWNLANDS OF LYDENBURG	31	116	25°4'28.21S	30°28'28E	Farm Portion
9	TOWNLANDS OF LYDENBURG	31	99	25°4'1.82S	30°27'48.03E	Farm Portion
10	TOWNLANDS OF LYDENBURG	31	458	25°4'38.65S	30°28'12.31E	Farm Portion
11	TOWNLANDS OF LYDENBURG	31	80	25°3'47.06S	30°28'9.99E	Farm Portion
12	TOWNLANDS OF LYDENBURG	31	114	25°4'2.1S	30°28'9.76E	Farm Portion
13	TOWNLANDS OF LYDENBURG	31	457	25°4'21.62S	30°28'15.12E	Farm Portion
14	TOWNLANDS OF LYDENBURG	31	471	25°4'34.09S	30°28'2.82E	Farm Portion
15	TOWNLANDS OF LYDENBURG	31	114	25°4'2.1S	30°28'9.76E	Farm Portion
16	EERSTE GELUK	30	1	25°3'15.31S	30°28'42.09E	Farm Portion

17	POTLOODSPRUIT	30	95	25°3'12.19S	30°27'49.54E	Farm Portion
----	---------------	----	----	-------------	--------------	--------------

Development footprint¹ vertices: No development footprint(s) specified.

Wind and Solar developments with an approved Environmental Authorisation or applications under consideration within 30 km of the proposed area

No nearby wind or solar developments found.

Environmental Management Frameworks relevant to the application



Environmental Management	LINK
Framework Olifants EMF	https://screening.environment.gov.za/ScreeningDownloads/EMF/Zone 4 6, 67, 78, 80, 92, 103, 122, 129.pdf

. ..

¹ "development footprint", means the area within the site on which the development will take place and incudes all ancillary developments for example roads, power lines, boundary walls, paving etc. which require vegetation clearance or which will be disturbed and for which the application has been submitted.

Environmental screening results and assessment outcomes

The following sections contain a summary of any development incentives, restrictions, exclusions or prohibitions that apply to the proposed development site as well as the most environmental sensitive features on the site based on the site sensitivity screening results for the application classification that was selected. The application classification selected for this report is:

Utilities Infrastructure | Electricity | Generation | Renewable | Solar | PV.

Relevant development incentives, restrictions, exclusions or prohibitions

The following development incentives, restrictions, exclusions or prohibitions and their implications that apply to this site are indicated below.

Incentive, restriction	Implication
or prohibition	
South African Protected	https://screening.environment.gov.za/ScreeningDownloads/Developmen
Areas	tZones/SAPAD OR 2022 Q4 Metadata.pdf

Proposed Development Area Environmental Sensitivity

The following summary of the development site environmental sensitivities is identified. Only the highest environmental sensitivity is indicated. The footprint environmental sensitivities for the proposed development footprint as identified, are indicative only and must be verified on site by a suitably qualified person before the specialist assessments identified below can be confirmed.

Theme	Very High sensitivity	High sensitivity	Medium sensitivity	Low sensitivity
Agriculture Theme	Schistervity	X	Schisterity	Scristivity
Animal Species Theme		X		
·	X	^		
Aquatic Biodiversity Theme				
Archaeological and Cultural	X			
Heritage Theme				
Avian Theme		X		
Civil Aviation (Solar PV)			Х	
Theme				
Defence Theme				Х
Landscape (Solar) Theme	X			
Paleontology Theme		Х		
Plant Species Theme			Х	
RFI Theme			Х	
Terrestrial Biodiversity Theme	Х			

Specialist assessments identified

Based on the selected classification, and the known impacts associated with the proposed development, the following list of specialist assessments have been identified for inclusion in the assessment report. It is the responsibility of the EAP to confirm this list and to motivate in the assessment report, the reason for not including any of the identified specialist study including the provision of photographic evidence of the site situation.

No Specialist Assessment Protocol

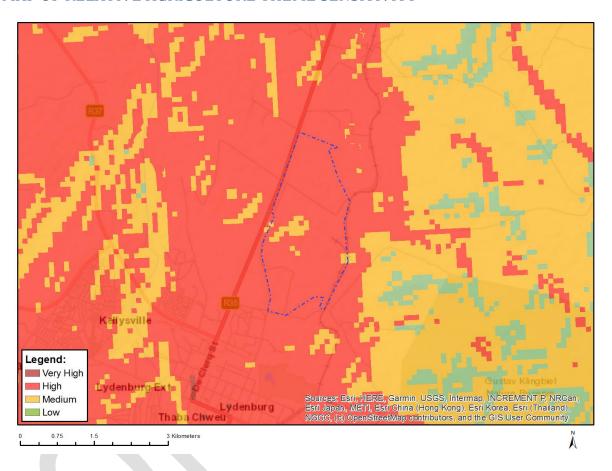
	assessment	
1	Agricultural Impact	https://screening.environment.gov.za/ScreeningDownloads/Asse
	Assessment	ssmentProtocols/Gazetted WindAndSolar Agriculture Assessme
		nt Protocols.pdf
2	Landscape/Visual Impact	https://screening.environment.gov.za/ScreeningDownloads/Asse
	Assessment	ssmentProtocols/Gazetted General Requirement Assessment P
		rotocols.pdf
3	Archaeological and	https://screening.environment.gov.za/ScreeningDownloads/Asse
	Cultural Heritage Impact	ssmentProtocols/Gazetted General Requirement Assessment P
	Assessment	rotocols.pdf
4	Palaeontology Impact	https://screening.environment.gov.za/ScreeningDownloads/Asse
	Assessment	ssmentProtocols/Gazetted General Requirement Assessment P
		rotocols.pdf
5	Terrestrial Biodiversity	https://screening.environment.gov.za/ScreeningDownloads/Asse
	Impact Assessment	ssmentProtocols/Gazetted Terrestrial Biodiversity Assessment
		Protocols.pdf
6	Aquatic Biodiversity	https://screening.environment.gov.za/ScreeningDownloads/Asse
	Impact Assessment	ssmentProtocols/Gazetted Aquatic Biodiversity Assessment Pr
		otocols.pdf
7	Civil Aviation Assessment	https://screening.environment.gov.za/ScreeningDownloads/Asse
		ssmentProtocols/Gazetted Civil Aviation Installations Assessme
		nt Protocols.pdf
8	Defense Assessment	https://screening.environment.gov.za/ScreeningDownloads/Asse
		ssmentProtocols/Gazetted Defence Installations Assessment Pr
		otocols.pdf
9	RFI Assessment	https://screening.environment.gov.za/ScreeningDownloads/Asse
		ssmentProtocols/Gazetted General Requirement Assessment P
		<u>rotocols.pdf</u>
10	Geotechnical Assessment	https://screening.environment.gov.za/ScreeningDownloads/Asse
		ssmentProtocols/Gazetted General Requirement Assessment P
		<u>rotocols.pdf</u>
11	Socio-Economic	https://screening.environment.gov.za/ScreeningDownloads/Asse
	Assessment	ssmentProtocols/Gazetted General Requirement Assessment P
		<u>rotocols.pdf</u>
12	Plant Species Assessment	https://screening.environment.gov.za/ScreeningDownloads/Asse
		ssmentProtocols/Gazetted Plant Species Assessment Protocols.
		<u>pdf</u>
13	Animal Species	https://screening.environment.gov.za/ScreeningDownloads/Asse
	Assessment	ssmentProtocols/Gazetted Animal Species Assessment Protoco
		<u>ls.pdf</u>
	•	

Page 7 of 19 <u>Disclaimer applies</u> 12/07/2023

Results of the environmental sensitivity of the proposed area.

The following section represents the results of the screening for environmental sensitivity of the proposed site for relevant environmental themes associated with the project classification. It is the duty of the EAP to ensure that the environmental themes provided by the screening tool are comprehensive and complete for the project. Refer to the disclaimer.

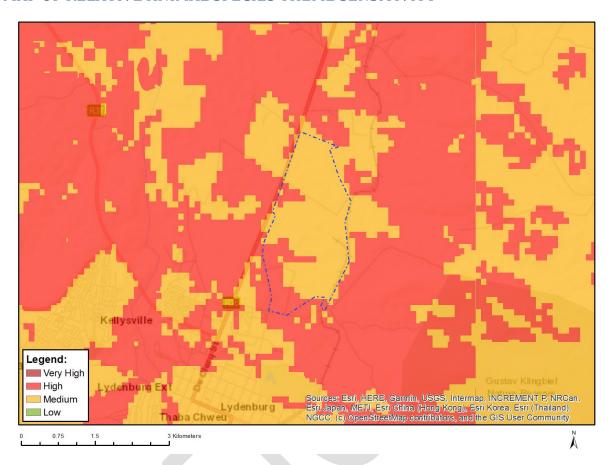
MAP OF RELATIVE AGRICULTURE THEME SENSITIVITY



Very High sensitivity	High sensitivity	Medium sensitivity	Low sensitivity
	X		

Sensitivity	Feature(s)
High	Land capability;09. Moderate-High/10. Moderate-High
High	Small Holdings;Land capability;09. Moderate-High/10. Moderate-High
Medium	Land capability;06. Low-Moderate/07. Low-Moderate/08. Moderate

MAP OF RELATIVE ANIMAL SPECIES THEME SENSITIVITY



Where only a sensitive plant unique number or sensitive animal unique number is provided in the screening report and an assessment is required, the environmental assessment practitioner (EAP) or specialist is required to email SANBI at eiadatarequests@sanbi.org.za listing all sensitive species with their unique identifiers for which information is required. The name has been withheld as the species may be prone to illegal harvesting and must be protected. SANBI will release the actual species name after the details of the EAP or specialist have been documented.

Very High sensitivity	High sensitivity	Medium sensitivity	Low sensitivity
	X		

Sensitivity	Feature(s)
•	
High	Aves-Geronticus calvus
Medium	Aves-Neotis denhami
Medium	Aves-Eupodotis senegalensis
Medium	Mammalia-Amblysomus robustus
Medium	Mammalia-Chrysospalax villosus
Medium	Mammalia-Crocidura maquassiensis
Medium	Mammalia-Dasymys robertsii
Medium	Mammalia-Hydrictis maculicollis
Medium	Mammalia-Ourebia ourebi
Medium	Invertebrate-Thoracistus peringueyi

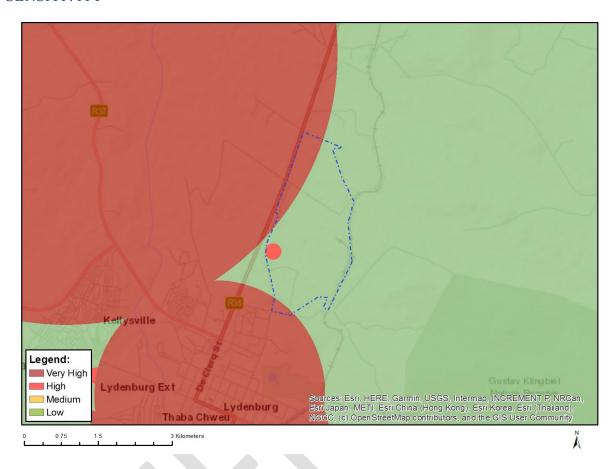
MAP OF RELATIVE AQUATIC BIODIVERSITY THEME SENSITIVITY



Very High sensitivity	High sensitivity	Medium sensitivity	Low sensitivity
X			

Sensitivity	Feature(s)
Low	Low sensitivity
Very High	ESA: Important subcatchments

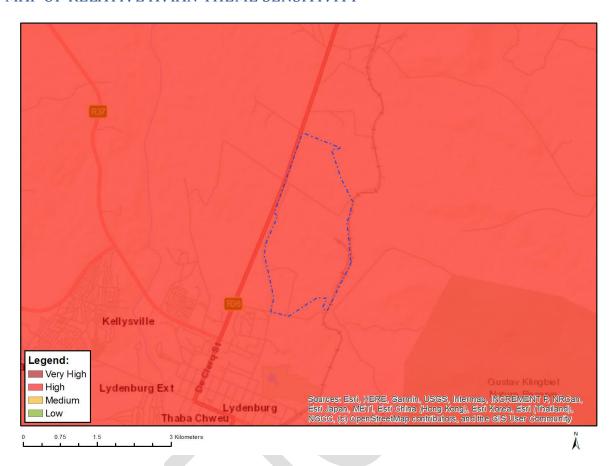
MAP OF RELATIVE ARCHAEOLOGICAL AND CULTURAL HERITAGE THEME SENSITIVITY



Very High:	sensitivity	High sensitiv	ity Medi	um sensitivity	Low sensitivity
X					

Sensitivity	Feature(s)
High	Within 150m of a Grade IIIa Heritage site
Low	Low sensitivity
Very High	Within 5km of a Grade I Heritage site
Very High	Within 2km of a Grade II Heritage site

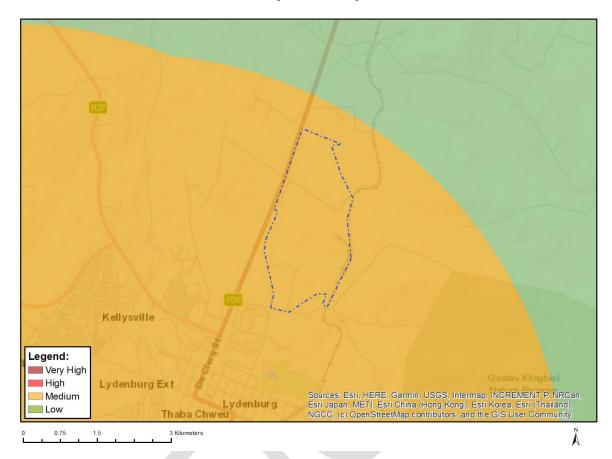
MAP OF RELATIVE AVIAN THEME SENSITIVITY



Very High sensitivity	High sensitivity	Medium sensitivity	Low sensitivity
	X		

Sensitivity	Feature(s)
High	within 20 km of known Cape Vulturerestuarants sites

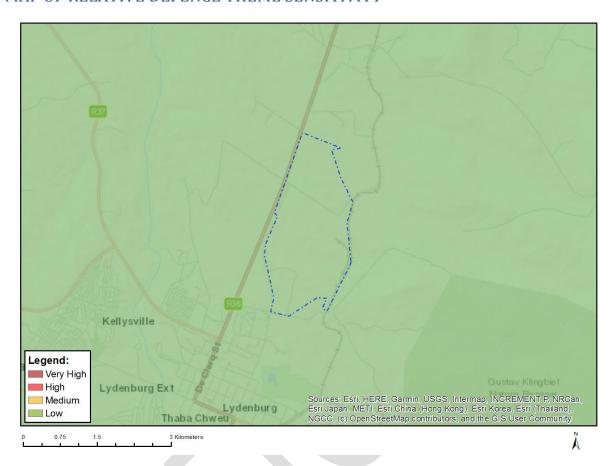
MAP OF RELATIVE CIVIL AVIATION (SOLAR PV) THEME SENSITIVITY



Very High sensitivity	High sensitivity	Medium sensitivity	Low sensitivity
		Х	

Sensitivity	Feature(s)
Medium	Within 8 km of an other civil aviation aerodrome

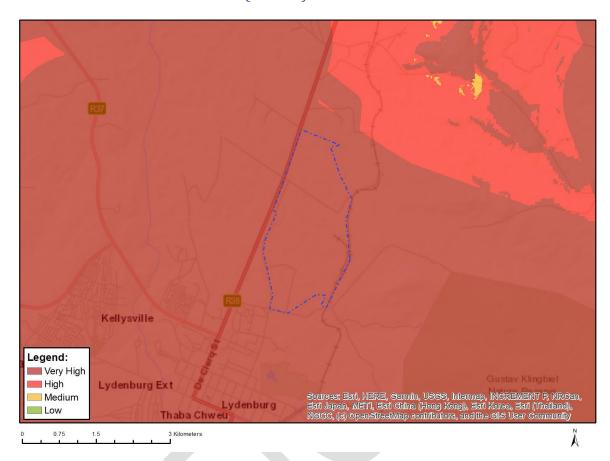
MAP OF RELATIVE DEFENCE THEME SENSITIVITY



Very High sensitivity	High sensitivity	Medium sensitivity	Low sensitivity
			Χ

Sensitivity	Feature(s)	
Low	Low sensitivity	

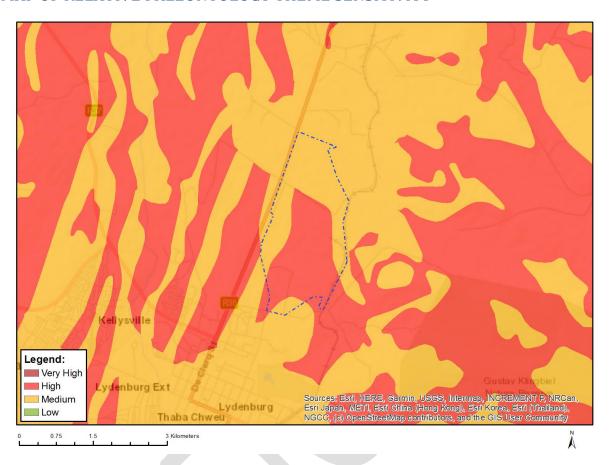
MAP OF RELATIVE LANDSCAPE (SOLAR) THEME SENSITIVITY



Very High sensitivity	High sensitivity	Medium sensitivity	Low sensitivity
X			

Sensitivity	Feature(s)
High	Between 500 and 1000 m of a town or village
High	Slope between 1:4 and 1:10
High	Within 500 m of a river
Low	Slope less than 1:10
Medium	Between a and 2 km of a town or village
Medium	Between 2 and 3 km of a game farm
Medium	Within 1000 m of a wetland
Very High	Within 500 m of a town or village
Very High	Nature Reserve
Very High	Within 1.5 km of a nature reserve
Very High	Within 250 m of a river

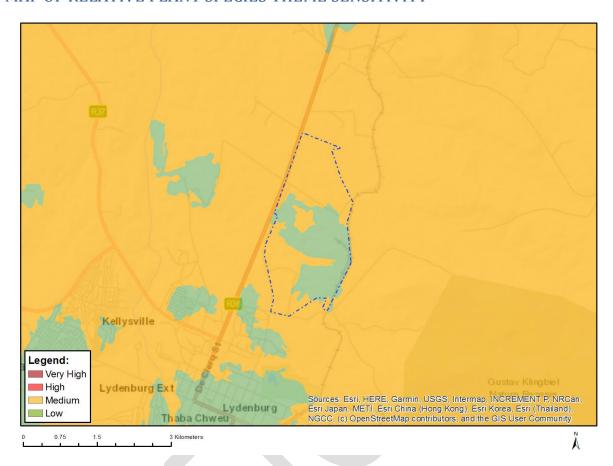
MAP OF RELATIVE PALEONTOLOGY THEME SENSITIVITY



Very High sensitivity	High sensitivity	Medium sensitivity	Low sensitivity
	X		

Sensitivity	Feature(s)	
High	Features with a High paleontological sensitivity	
Medium	Features with a Medium paleontological sensitivity	

MAP OF RELATIVE PLANT SPECIES THEME SENSITIVITY

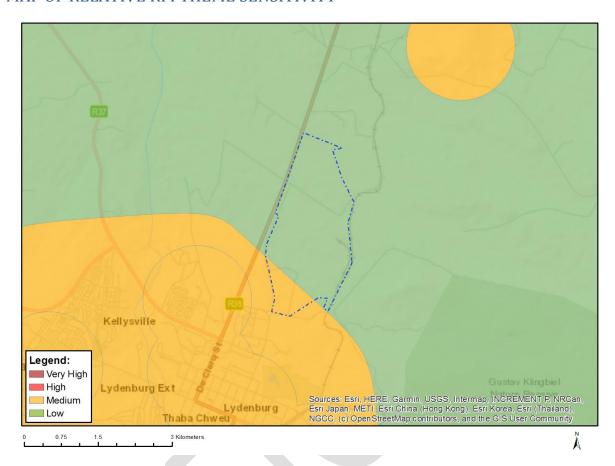


Where only a sensitive plant unique number or sensitive animal unique number is provided in the screening report and an assessment is required, the environmental assessment practitioner (EAP) or specialist is required to email SANBI at eiadatarequests@sanbi.org.za listing all sensitive species with their unique identifiers for which information is required. The name has been withheld as the species may be prone to illegal harvesting and must be protected. SANBI will release the actual species name after the details of the EAP or specialist have been documented.

Very High sensitivity	High sensitivity	Medium sensitivity	Low sensitivity
		Х	

Sensitivity	Feature(s)
Low	Low Sensitivity
Medium	Sensitive species 908
Medium	Sensitive species 285
Medium	Sensitive species 1237
Medium	Sensitive species 264

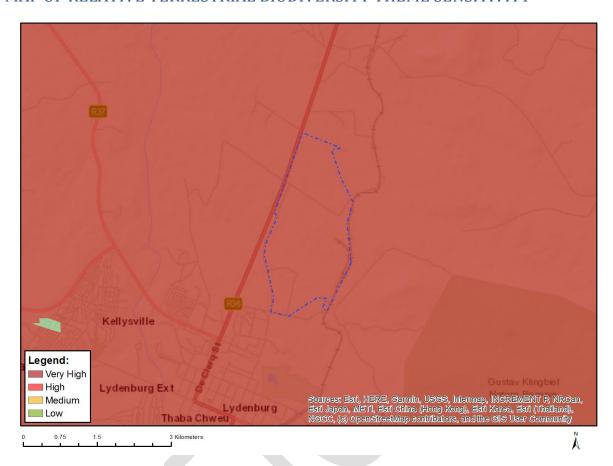
MAP OF RELATIVE RFI THEME SENSITIVITY



Very High sensitivity	High sensitivity	Medium sensitivity	Low sensitivity
		X	

Sensitivity	Feature(s)
Low	Low sensitivity
Medium	Within 5 km of a Sentech High Power Terrestrial Broadcasting Facility

MAP OF RELATIVE TERRESTRIAL BIODIVERSITY THEME SENSITIVITY



Very High sensitivity	High sensitivity	Medium sensitivity	Low sensitivity
X			

Sensitivity	Feature(s)
Very High	ESA: Protected Area buffer
Very High	National Protected Area Expansion Strategy (NPAES)
Very High	Lydenburg Nature Reserve